

## Enhanced Earth System Teaching through Regional and Local (ReaL) Earth Inquiry

Ross, R.M., Duggan-Haas, D., Kissel, R.A., Auer, S.L., Besemer, C., Chapman, E.S. Paleontological Research Institution, 1259 Trumansburg Road, Ithaca, NY 14850



Teaching Earth system science presents unique challenges to inquiry-based methods because the subject matter is often found outside of classroom walls and is unique to each community. Furthermore, student investigations of Earth systems in their community require that educators possess the sufficient content knowledge to engage learners in open inquiry, observations, and analysis.

Through *Enhanced Earth System Teaching through Regional and Local (ReaL) Earth Inquiry*, a professional development (PD) and curriculum materials development project funded by the National Science Foundation (NSF DRL 0733303), we are developing an approach oriented around place-based observation and analysis that employs


- (1) a "virtual fieldwork experience" (VFE) approach to engaging students,
- (2) teacher-friendly content resources that facilitate interpretation of local examples, and
- (3) teacher PD programs in each region to foster implementation and prototype our approaches.

### VIRTUAL FIELDWORK EXPERIENCES

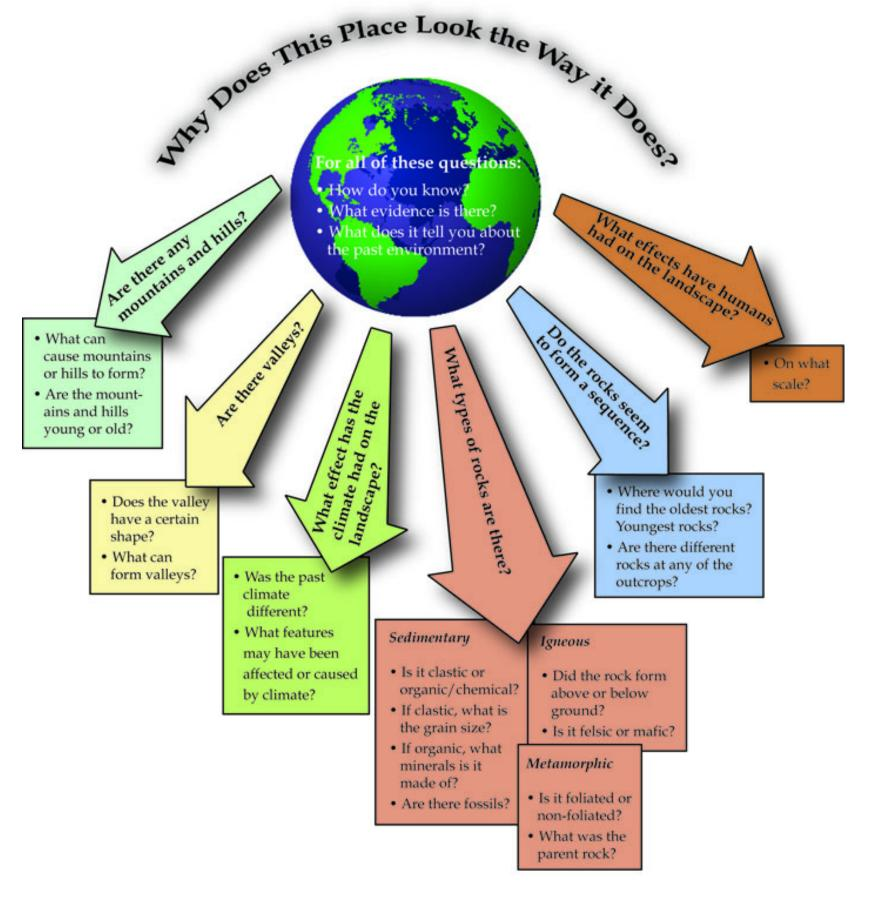
Fieldwork is crucial to geology education, yet in 2006, 24% of Earth science teachers were not Earth science certified (CCSSO, 2009). Is it reasonable to expect teachers who have not had field experience themselves to lead meaningful fieldwork for their students? Fieldwork is a core activity for applying inquiry to real-world scenarios. How can we support teachers in using local and regional geology to teach Earth science in an inquiry-based way?

- . The PD program begins with a face-to-face workshop involving fieldwork at geologically interesting sites. This provides a brief, mentored introduction to fieldwork.
- . As teachers work in the field and classroom, they also collaboratively create a virtualfieldwork experience of the field sites for use in their classrooms.
- The program continues post-workshop through virtual study groups in which the teachers complete the VFE they began during the workshop and support each other as they create VFEs of sites near their schools.

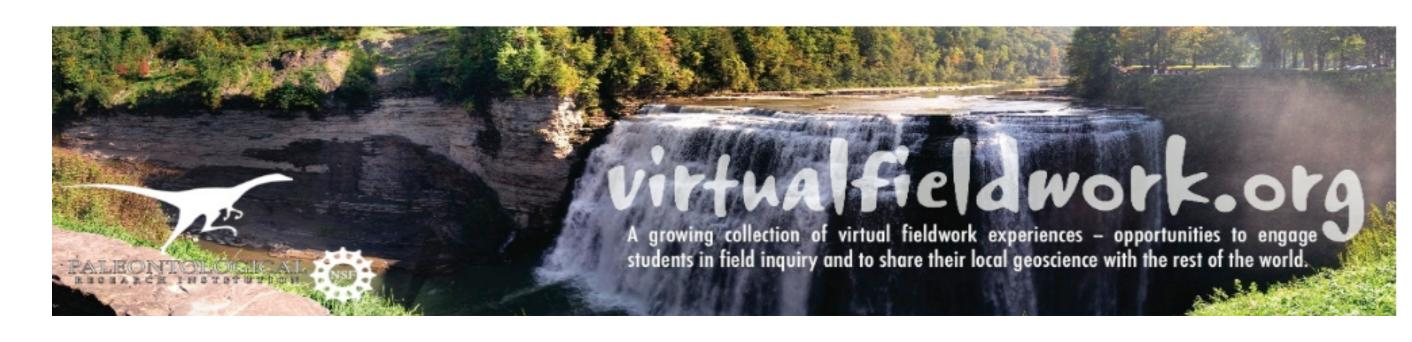
Virtual FieldWORK involves the kind of active inquiry experienced during problem solving at actual field sites. A real-life example involving science research is the Mars Rover Expedition.



http://marsrover.nasa.gov/gallery/press/spirit/20090826a/Calypso\_L257F\_br.jpg

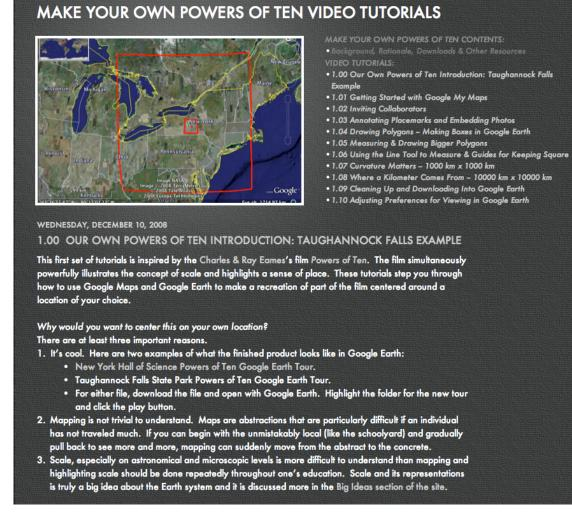


The question, "Why does this place look the way it does?" is an overarching question in any given virtual fieldwork context.



Through the collaborative process of creating a VFE of the workshop field sites, teachers learn the skills needed to create a VFE of their local site and to consider their local environment as a classroom.

VFE creation requires close study of field sites with considerations of what would be relevant to a scientist in the field. This is explicitly intended to be a step towards actual fieldwork with students.



R Powers of Ten Google Earth Tour.

file and open with Google Earth. Highlight the folder for the new tour

I. Maps are abstractions that are particularly difficult if an individual begin with the unmistakably local (like the schoolyard) and gradually apping can suddenly move from the abstract to the concrete.

Ind microscopic levels is more difficult to understand than mapping and epeatedly throughout one's education. Scale and its representations system and it is discussed more in the Big Ideas section of the site.

Es focusing on scale, are

Place name (hyperinked to teacher page)

Arbuckle Mountains, OK

Taughannock Falls, NY

Cascade Mountains, OR

Cas

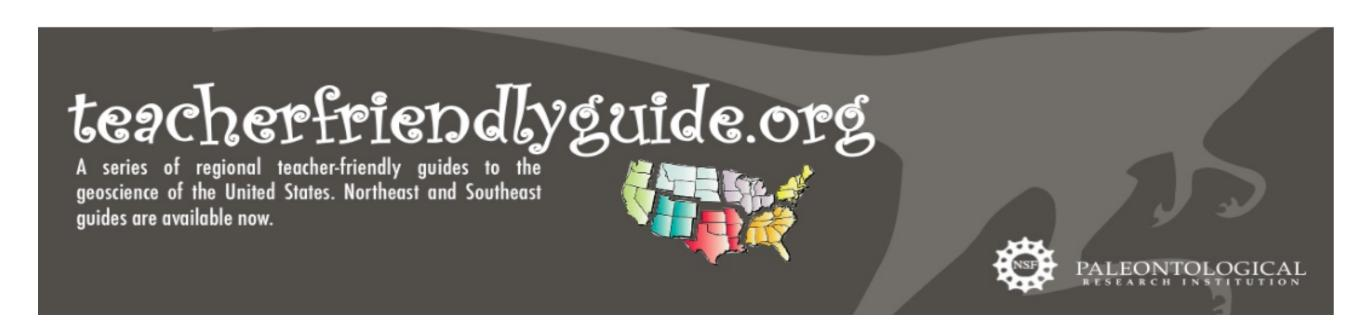
4

As the project continues, a database of VFEs at VirtualField-work.org will grow to become a resource not only for teachers in the program but for any teacher or interested learner.

# 3

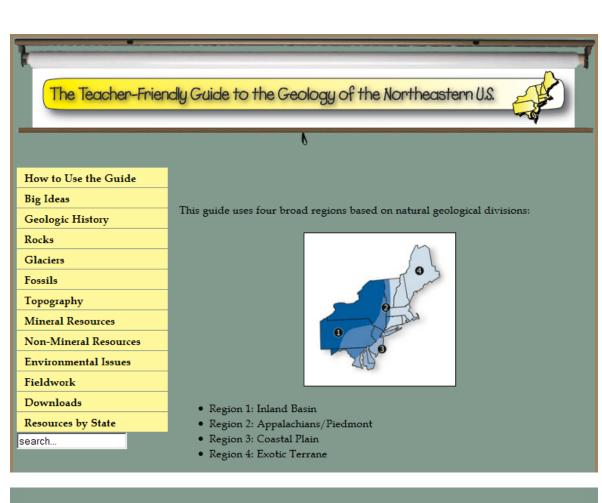
Instructions for creating VFEs, including exercises focusing on scale, are available at virtualfieldwork.org.


#### TEACHER-FRIENDLY GUIDES



The content resources being developed include a **nationwide series of "Teacher-Friendly Guides"** for teaching about regional and local Earth science. The series, available online at **TeacherFriendlyGuide.org**, will include seven guides at the end of the project: Northeastern, Southeastern, Midwestern, South Central, Rocky Moutain, Southwestern, and Western.



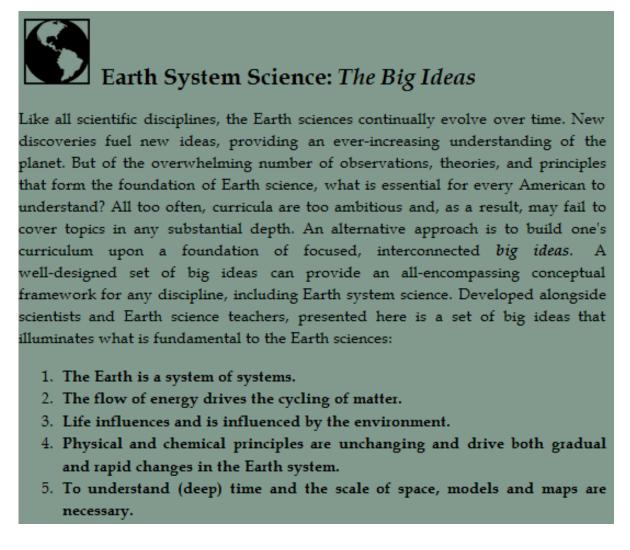






### PROFESSIONAL DEVELOPMENT

ReaL ESS is designed and implemented with careful attention to research on effective science teacher professional development; to the science of how people learn; and to the nature of scientific inquiry.



Critical to developing broad Earth systems science literacy is the synthesis of a concise list of principles that are essential to understanding the Earth. "What is vital for all Americans to understand about Earth?" To provide an underlying network of literacy principles that cut across the Earth science content of the project, we are using a set of five big ideas and two overarching questions. The ultimate goal of the project is for students to apply an inquiry-based understanding of Earth systems to their personal lives, thinking of and answering questions about processes in the natural world around them.